Leveraging OGC Services with GeoExt

Andreas Hocevar

ahocevar@opengeo.org



About this Tutorial

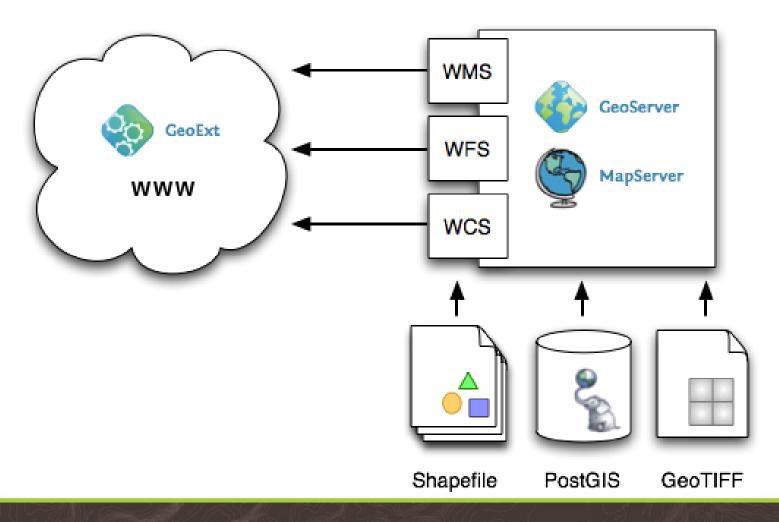
- No hands-on workshop but ask questions anytime!
- See small code snippets and config objects and how they play together to build a rich application
- Materials provided for download

GeoExt

- OpenLayers is great for maps, but lacks a rich
 UI Ext JS provides the UI, but lacks mapping
- GeoExt brings together the mapping power of OpenLayers with the rich UI of GeoExt
- GeoExt provides GIS related widgets
- GeoExt turns OpenLayers Formats and objects into Ext JS data components



GeoExt & OGC Services

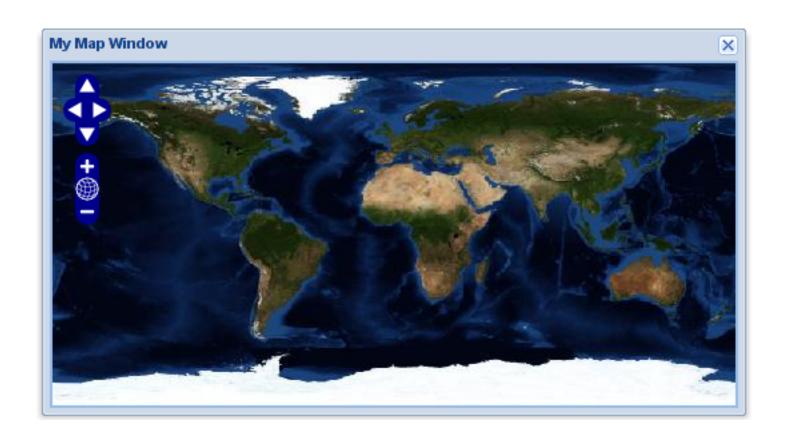




Today's Agenda

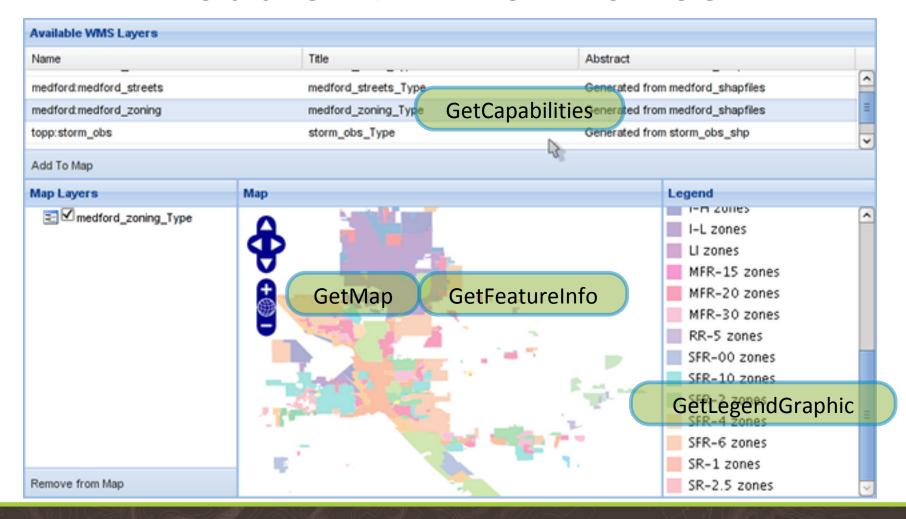
- Learn the basics of GeoExt
- See how to create a WMS browser
- See how to create a WFS-T editor
- See more OGC standards in action: Filter Encoding and SLD

Module 1: GeoExt Basics



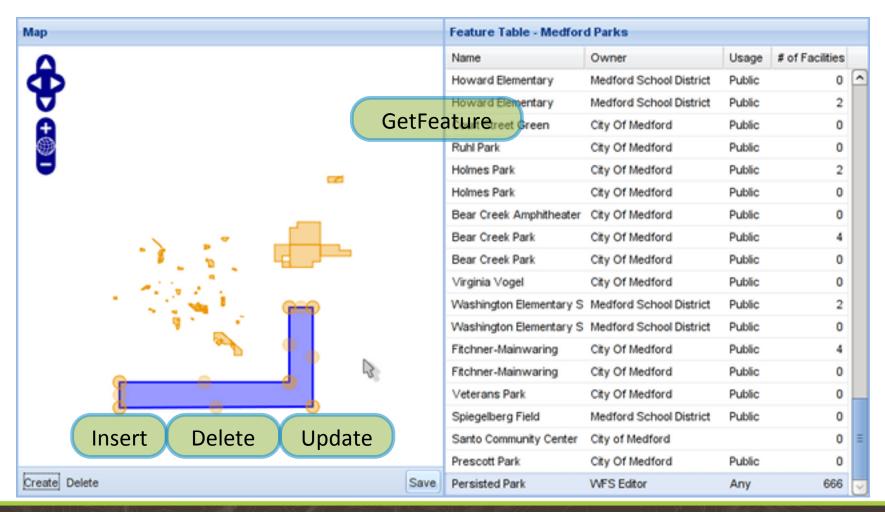


Module 2: WMS-Browser



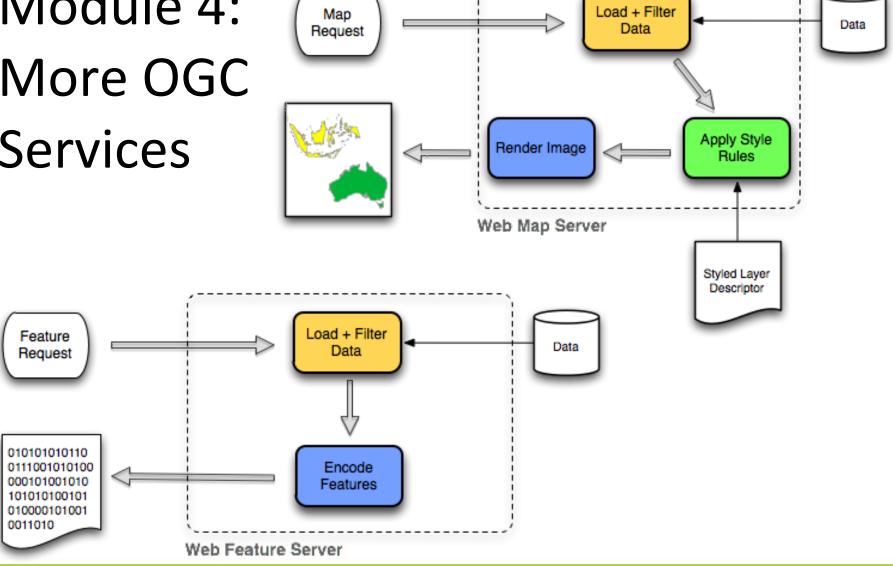


Module 3: WFS Editor





Module 4: More OGC Services





Try this at Home!

http://presentations.opengeo.org/2009_FOSS4G/gx_tutorial.zip

Thanks for your Feedback

http://tinyurl.com/foss4g-survey

Code: TUT-06-54

